

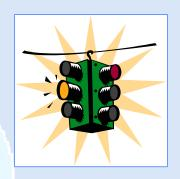






# Purpose of GDACS

 Reliable alert notification after sudden-onset disasters



 Facilitated information exchange among stakeholders to coordinate the disaster response operations (relief phase)





### What is GDACS



#### Network

- Disaster information services (Currently: Reliefweb, Virtual OSOCC, EC/ASGARD, UNOSAT, HEWS)
- Disaster managers in disaster-prone and responding countries/organisations



#### Standards

- Protocols for data exchange among systems
- Procedures for information exchange among stakeholders
- GLIDE



#### •Web-platform:

- Alert notification after sudden-onset disasters
- Information exchange and coordination





# Scope

- Sudden-onset disasters
  - Natural
  - Technological
  - Environmental
  - (No complex emergencies)











### **Stakeholders**

- Affected countries
- Donor countries and organisations
- Scientific institutions









# GDACS Homepage at www.gdacs.com

🔃 This website wants to install the following add-on: 'Adobe Flash Player 9' from 'Adobe Systems Incorporated'. If you trust the website and the add-on and want to install it, click here...



The Global Disaster Alert and Coordination System provides near realtime alerts about natural disasters around the world and tools to facilitate response coordination, including news, maps and V. OSOCC.

RSS

Earth)

**Current events** 

About GDACS

Archive

Alert subscription

About alerts

Early Warning (HEWSWeb)

You are not logged in | Log in

#### Current Disaster Events

Events in this list are picked up from multiple sources and automatically analyzed by a computer program to determine the likelihood of humanitarian intervention. News is collected automatically from over 800 on-line sources.

Earthquakes Orange alerts or M>6 in the last 4 days more events... Note: based on preliminary magnitude; most recent seismic parameters can be different

Last updated: 7 min ago

Floods Bulletins provides by Dartmouth Flood Observatory based on media reports | more events...

Last updated: 17 hours ago

Flood 179 in Somalia

DFO-2006-08-24 to 2006-09-12

Flood 178 in Nepal

DFO-2006-08-26 to 2006-09-13

■ FL-2006-000127-NPL

Flood 175 in Thailand

DFO-2006-08-20 to 2006-09-12

■ FL-2006-000125-THA

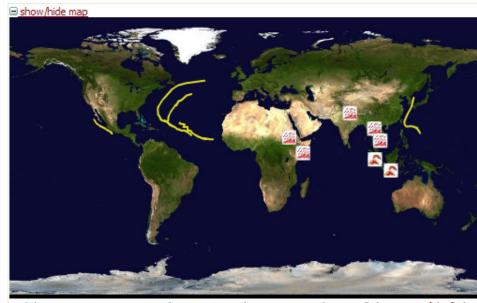
Flood 174 in Sudan and Ethiopia DFO-2006-08-13 to 2006-09-13

EI -2006-000123-SDN

Flood 173 in Cambodia and Vietnam DFO-2006-08-10 to 2006-09-12

■ FL-2006-000130-KHM

Flood 171 in Burkina Faso, Niger, Mali and Nigeria



Click on any icon to get report on the event. To see the map, you must have installed version 8 of the flash player. The events included in the map above are less than 4 days old.

#### Legend

Based on the location and magnitude of the disasters and the local population and their vulnerability, disasters are classified in three classes:















Internet









100% \*



### Virtual OSOCC

- Web based information management
- Restricted access
- Real-time coordination of response

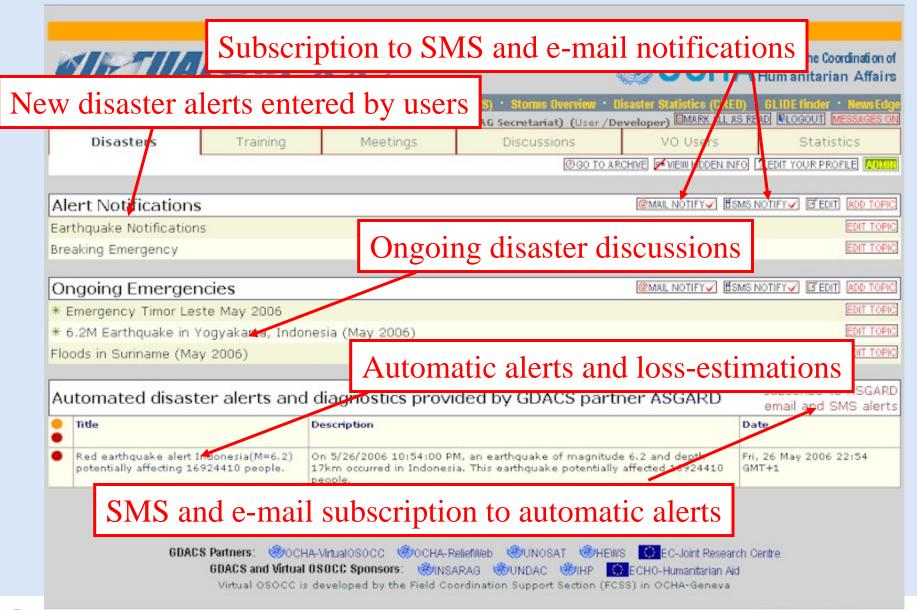
http://ocha.unog.ch/virtualosocc







### Virtual OSOCC Disaster Overview







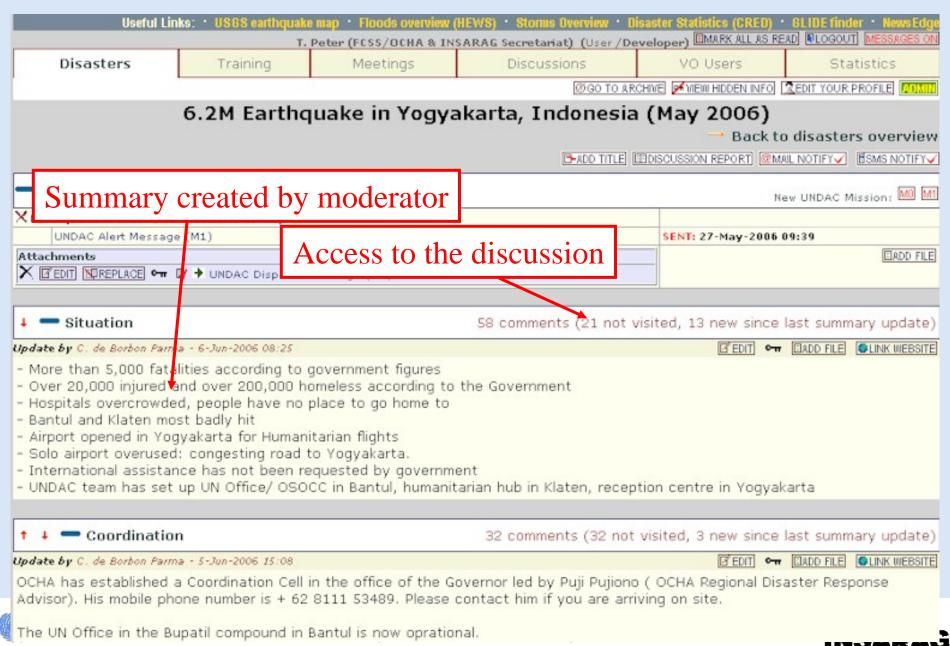
## Virtual OSOCC Maps & Satellite Images

Me	ankets, Food, dicines, Single Use	amount 14,5 tonnes	Polish Humanitarian Organisation, 6- Polish Red Cross, Caritas Poland, 20	Feb- details				
12.3.5	(A-1							
	Maps provided by UNOSM Request map from UNOS							
ар	Title	Description		Date Deta				
	Pleret own ar visity, Indon Post-disaster satellite imag Map Sheet 10	nesia. Indonesia. Post-disaster image. D cover the whole area) Scale: 1:5,0 e. Atlas Datum: WGS 1984 Map created: 1	ear natural colour image of Pleret town and vicinity, Date of acquisition: 31 May 2006 Map sheet 1C (15 maps to 2000 for A3 hardcopy printing Projection: UTM zone 49 South 13 June 2006, version 1.2	Ned, 14 Jun 2006 08:39:10 UTC				
1	Pleret town ar vicinity, Indor Post-dis satellite Map She	nesia. Indonesia. Post-disaster image. D	ustomised satellite images of Stellite images of Stellite images of Map sheet 1D (15 maps to	wed, 14 Jun 2006				
-	Pleret town ar vicinity, Indon Post-disaster satellite imag Map Sheet 1E	nesia. Indonesia. Post-disaster image. D cover the whole area) Scale: 1:5,0 e. Atlas Datum: WGS 1984 Map created: 1	ar natural colour image of Pleret town and vicinity, Date of acquisition: 31 May 2006 Map sheet 1E (15 maps to 000 for A3 hardcopy printing Projection: UTM zone 49 South 13 June 2006, version 1.2	Wed, 14 Jun 2006 08:35:01 UTC				
	Pleret town ar vicinity, Indon Post-disaster satellite imag Map Sheet 1F	nesia. Indonesia. Post-disaster image. D cover the whole area) Scale: 1:5,0 e. Atlas Datum: WGS 1984 Map created: 1	ear natural colour image of Pleret town and vicinity, Date of acquisition: 31 May 2006 Map sheet 1F (15 maps to 000 for A3 hardcopy printing Projection: UTM zone 49 South 13 June 2006, version 1.2	Wed, 14 Jun 2006 08:33:38 UTC				
	Pleret town an vicinity, Indon Post-disaster	nesia. Indonesia. Post-disaster image. D	ar natural colour image of Pleret town and vicinity, Date of acquisition: 31 May 2006 Map sheet 2C (15 maps to 000 for A3 hardcopy printing Projection: UTM zone 49 South	Wed, 14 Jun 2006 08:31:58 UTC				





### Virtual OSOCC Disaster Overview



# Virtual OSOCC Relief Teams

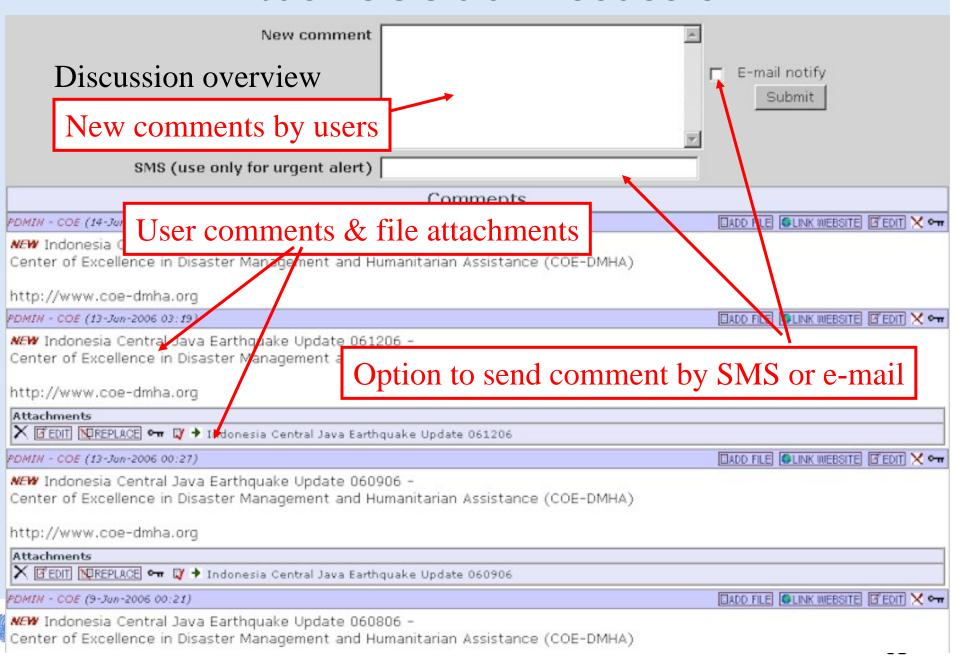
### Overview of international relief teams

Туре	Status	Relief Team	Donor	Arrival	Details
Health	Mission completed	Ministry of Foreign Affairs	France	29-May-2006 16:00	details 3 EDIT
Assessment	Mission completed	Ministry of Foreign Affairs	France	28-May-2006 00-00	details 3 EDIT
Health	Mission completed	Ministry of Foreign Affairs	France	31-May-2006 17:35	details ( EDIT
Vater/Sanitation	Mission completed	MOFA - Emergency office	Italy	31-May-2006 02:00	details @ EDIT
Water/Sanitation	Mission completed	THW German Agency for Technical Relief	sermany	29-May-2006 17:00	details G EDIT
Users can add new teams, as required					details CEDIT
Assessment	Deployed	Australian Aid International	Australia	22 May-2006 14:00	details (FEDIT)
Assessment	Deployed	SDC Humanitarian Aid Team	Switzerland	28-May-2006 00:00	details @ EDIT
Assessment	28-May-2006 17:35	details @ EDIT			
		Japan Disaster Relief Team (JDR)	Japan	28-May-2006	details [3' EDIT]
Assessment	Deployed			20:20	CIADD FILE





### Virtual OSOCC Discussion



# Challenges Ahead

- Establishment of GDACS Focal Points
  - Raise awareness
  - Provide information through Virtual OSOCC
  - Assist in defining standards
- Revision of reporting standards
  - Quality and quantity of priority needs
  - Pledged and deployed resources
  - Timeliness
- On-line simulation exercises
  - Practice information exchange procedures
  - National and international disaster managers
  - From disaster event until arrival of international assistance











